St Neots Maths Trail

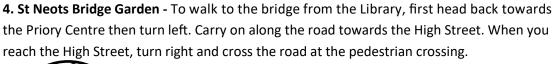


1. Tebbutts Road Car Park - Start at the car park and walk east. Cross the New Road and continue along Tan Yard. Tan Yard becomes St Anslem's Place. Keep going to the car park.

2. Priory Centre and Oast House - At the end of the road you will reach a car park. Take care when walking through the car park towards the back of the Oast House. Follow the pavement around the right of the Oast House to the Priory Centre.

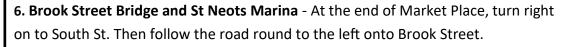


3. St Neots Library - The Library is round the corner from the Priory Centre, towards the supermarket.



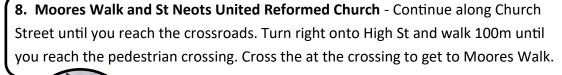


5. Market Place Memorial - In the centre of the Market Place you will find the memorial. Please take care when walking through the parked cars.





7. St Neots Parish Church - At the end of Brook Street, where Church Street begins, you will find the parish church on your left.





9. St Neots Museum - Continue along the High Street until you reach the next crossroad. Turn right onto New Street and walk for 1 minute to reach the Museum.

It is possible for you to start at any of the points on the trail and follow the route in any direction as you wish. If you decide to start at a different point, please take this into consideration when following the directions above.





